ITEM DESCRIPTION	STATUS	LOCATION	DONOR #	ITEM#	
Grant, Oso Township, Frontenac 1865, parchment, John Burke 1865- 15.5" x 13.5". (Original copy)	D 2003	Legal Transaction File	14	12	
Post office contract, 3 sheets, laminated photocopy.	D	On trunk at mail coach	15	10	
Lease - Blackburn (needs more description)	D	Lease - Middleville Deeds/Wills, Cabinet under TV, in plastic tub.	15	14	
Deed, June 28, 1881, Alexander McKay, Township of Lanark. Sale of property to James McKay	D 2015	Legal Transaction File	214	26	
Marriage Certificate: Alexander Moffat to Ellen J. Whitten 1879, Clayton ON in 44.12	D	Genealogical libraty	215	10	
Deeds - Photocopies, (a & b) Alex McKay's Land Purchases	D	Case #1, Drawer 3	19	14	
Wills - a) Hugh Munro, Darling Township, 1886, (b) Janet McKay, Pakenham Township. 1890	D	Legal Transaction File	19	15	
Discharge Certificate (Canadian Overseas Expeditionary Forces) for A.G. McDougall (130th Battalion). Reason for discharge: underage for war service	D	WWI exhibit	19	17	
Deeds - (McKay History) (1990's May all belong to Charlie McKay), Photo Stats; a) Arthur McKay to Alexander McKay b) James Smith to William Middleton c) Margaret Campbell and Katherine Evans to Betsy McKay d) Same people as "c", different details e) John S. Penman to Robert W. Penman f) Robert McNeil to William Middleton g) W. Middleton to A. McKay h) Crown Grant to Hugh McKay i) Hugh McKay to William Middleton	D	Legal Transaction File	19	16	
Deed, April 19, 1851, between (Dougall McEwen and wife Margaret McEwen) and Crawford Dodds	D	Legal Transaction File	38	14	

Title search (A)NE 1/2 lot 26,Con 3, Lanark Twp.,1881 (B) NE 1/2 Lot 24, Con 3, Lanark Twp., 1881 © Additional Title search for lot 23, 24,26		Room #1, Tubs, under television	312	2(A)&(B) 2(C)	
(A) Mortgage, Ed. J. Campbell Esq., Margaret McHart, 1905-1906 (B)Assignment of W 1/2 Lot 24, Con 3, Lanark Twp. From HenryBulloch to Robert M. Coombs		Room #1, Tubs, under television	312	3(A)&(B)	
Fire Insurance Contract, Robert Playfair,March 1900		Room #1, Tubs, under television	312	4	
Deed of Sale, Angus McCallum to Daniel Currie, Wm. Caldwell, John Gunn, AlexMcCallum, Trustees for School Section #3, Lanark, 1842		Room #1, Tubs, under television	312	5	
Registry Office, Abstract of Title for W 1/2 Lot 23, Con 4, Lanark Twp., 1926 W 1/2 Lot 24, Con. 4, Lanark Twp., 1926E 1/2 Lot 23, Con.3 Lanark Twp., 1926	D	Room #1, Tubs, under television	312	6	
Mortgage, (A)Henry Bulloch to Alex R. McIntyre 1877 200 acres, E 1/2 Lot 24, Con 3, Lanark Twp.,E 1/2 Lot 26, Con. 3, Lanark Twp. (B)Mortgage, Henry Bulloch to John Weston 1881 C Quick Claim Deed, Henry Bullochto Robert B. Playfair, Dec. 1899 (D) Mortgage, Henry Bulloch to William Croft E 1/2 lot 24, Con.3, & E 1/2 Lot 26, Con 3, Lanark Twp., 1877 (E)Mortgage, Henry Bulloch to Robert M. Coombs NE 1/2 Lot 24 & E 1/2 Lot 26, Con. 3, Lanark Twp., 1878	D	Room #1, Tubs, under television	312	7(A)(B) C (D)	
Mortgage, James Yuill to Ephraim Armour, Paid & Dischargedjust front cover	D	Room #1, Tubs, under television	312	8	

(A)Mortgage, pd & dischargedR.B. Playfair to Jesse A. Waddell, May 1904. lot 24, Con 3, Lanark Township. (B)Assignment of Mortgage, Jesse A Waddell to John F. O'Neil, Perth, 1904	D	Room #1, Tubs, under television	312	9 A &B	
1881-(A)-Assignment of Mortgage( 2 copies)Robert M. Coombs to Francis A. Hall, NE 1/2 lot 24 & E 1/2 lot 26 Con 3, Lanark Twp. (B)(2 copies) Assignment of Crown Land, W 1/2 Lot 24, Con 3, Lanark Twp. Robert M. Coombs to F.A. Hall	D	Room #1, Tubs, under television	312	10 (A)(B)	
Deed of landWilliam Croft to Andrew Wilson1878 E 1/2 Lot23, Con 3, Lanark Twp.	D	Room #1, Tubs, under television	312	11	
Deed of Land1886(A)Paul Cummings,Elder, to Paul Cummings, YoungerPart W 1/2 Lot 24, Con 4, Lanark Twp. (B)Deed of Land, Paul Cummings, Jr. to Andrew Wilson, Part West 1/2 Lot24, Con 4, Lanark Twp. Doesn't look like it was registered until 1892	О	Room #1, Tubs, under television	312	12 (A)(B)	
Deed of Land, 1889, Andrew Wilson to James Scoular, NE 1/2 Lot 23, Con 3 & W 1/2 Lot 23, Con 4, Lanark Twp.	D	Room #1, Tubs, under television	312	13	
Mortgage, James <u>Scoular</u> & Hamilton McNeil to AndrewWilson, for NE 1/2 Lot 23, Con 3 & W 1/2Lot 23, Con 4, Lanark Twp. 1889	D	Room #1, Tubs, under television	312	14	
Deed of Land.James Scoular & Hamilton McNeil to AndrewWilsonW 1/2 Lot 24, Con 4,NE1/2 lot 23, Con 3W1/2 Lot 23, Con 4	D	Room #1, Tubs, under television	312	15	
Deed of LandAndrew Wilson to James Yuill, Dec. 1891W 1/2 lot 24, 4th Con.,NE 1/2 lot 23, 3rd Con., W 1/2 lot 23, 4th Con. Lanark Twp.	D	Room #1, Tubs, under television	312	16	

MortgageJames Yuill to Andrew Wilson ,Dec. 1891W 1/2 lot 24,Con 4 ,NE 1/2 lot 23, Con.3W 1/2 lot 23 Con 4, Lanark Twp.	D	Room #1, Tubs, under television	312	17	
Deed of Land, Matthew Yuill to James Yuill1919W 1/2 lot 24, Con 4NE 1/2 lot 23, Con 3W 1/2 lot 23 Con 4, Lanark Twp.		Room #1, Tubs, under television	312	18	
Deed of LandAlex B. Yuill to James Yuill 1921W 1/2 lot 22, Con 4, Lanark Twp.		Room #1, Tubs, under television	312	19	
Deed of LandRobert B. Playfair to James Yuill, 1907200 acres, lot 24 Con 3, Lanark Twp.		Room #1, Tubs, under television	312	20	
A poorly done photocopy of deed to Borrowman farm at Middleville.	D	Library - Borrowman album	44	29	
Will of Helen Davidson Borrowman, 2nd wife of Wm. Borrowman. In this will she mentions John Borrowman, William's son being disinherited but for a shilling which he must come to Canada to collect.	D 2015	still at Alice's	44	37	
Grant, original, John McPherson June 21, 1837. Part of Lot 5, Concession 6, Lanark.	D 90's	Legal Transaction File	111	24	
Deed, original, William McPherson to Gabriel Peacock, 1874. 100 acres of land, west half of Lot 13, Concession 7, Lanark.	D 90's	Legal Transaction File	111	25	
Property sale-The Estate of Caroline Reid selling farm to James Bowes, 1935. Part of west half of Lot 15, Concession 6, Lanark.	D 90's	Legal Transaction File	111	26	
Deed, William Miller to Matthew Miller, 1882	D 90's	case 1 drawer 3 left	111	33	
Deed, Matthew Miller to William Harding,1894	D 90's	Legal Transaction File	111	34	
Deed, Robert W. Penman to Alex McKay, January 13, 1908. East half of Lot 21, Concession 8, Lanark.	D	Legal Transaction File	111	58	

Dalhousie Township, Treasurer's Deed. West half of lot #26 in the 6th Concession. Dated December 21, 1894. James Herron gets this property for accrued taxes. (original copy with official seal)	D	In Keith Storie file in tub, rm 1	122	376.33	
Crown sale (original copy). Grant to Alexander Lawson. December 18, 1861.	D	In Keith Storie file in tub, rm 1	122	376.34	
Deed of land. March 1878. James Hearn and Janet Hearn to John Hearn Jr. North-west part of east half of Lot #7 of the 2nd Concession, Lanark Township (20 acres). (original copy)	D	In Keith Storie file in tub, rm 1	122	376.35	
Deed of Bargain and Sale from John Gillies to James Munro. Dated 1852. One half acre (part of the south-west half of lot #9, 3rd Concession, Lanark Township). (original copy)	D	In Keith Storie file in tub, rm 1	122	376.36	
Mortgage. May 1, 1871. John and Mary Hearn receive a mortgage from John Gillies for \$2,800. Payable in seven equal annual instalments of \$400. The half-acre of James Munro and the half-acre conveyed for a school site exempt from this title. (original copy)	D	In Keith Storie file in tub, rm 1	122	376.37	
Indenture of Bargain and Sale. Alec. Munro and wife to John Hearn. October 14, 1863. 100 acres of land, east half of lot #9 in the 3rd Concession, Lanark Township. (original copy).	D	In Keith Storie file in tub, rm 1	122	376.38	
Mortgage with power of sale. John Yuill and Mary Yuill to Thomas Wilson. Dated June 28, 1865 (?). North-east half of lot #8, Concession 2, Lanark Township. (original copy)	D	In Keith Storie file in tub, rm 1	122	376.39	

Indenture of Bargain and Sale. John Yuill to Eliza Pepper (John Yuill was from Stratford, Perth County. Employed as a carpenter). June 12, 1874. Part of north-east half of lot #8, Concession 2, Lanark Township. (original copy)	D	In Keith Storie file in tub, rm 1	122	376.41	
Indenture of Bargain and Sale. Eliza and William Pepper to James Heron and John Heron Jr. October 23, 1884. Part of north-east half of lot #8, Concession 2, Lanark Township. (photocopy of original).	D	In Keith Storie file in tub, rm 1	122	376.42	
Deed of bargain and sale. William Stead and Elizabeth Stead to John Heron. September 18, 1854. 100 acres of land, west half of lot #10, 4th Concession, Lanark Township. (original copy).	D	In Keith Storie file in tub, rm 1	122	376.43	
Deed of bargain and sale between James Keating (Darling Township) & Ellen Keating and John Keating (Lanark Township). December 21, 1859. 200 acres of land, north-east half of lot #9 and south-west half of lot #9, Concession 2, Lanark Township. (original copy)	D	In Keith Storie file in tub, rm 1	122	376.44	
Deed of bargain and sale. James Henderson & wife (?) Henderson to John Keaten. July 12, 1860. Part of west half of Lot #10, Concession 2, Lanark Township. (original copy) (Keaten/Keaton/Keating are often the same people)	D	In Keith Storie file in tub, rm 1	122	376.46	
Deed of land. January 19, 1886. James Munro (Dalhousie Township) to James Herron and John Herron Jr. South-west half of lot #9, Concession 3, Lanark Township (one half-acre of land). (original copy)	D	In Keith Storie file in tub, rm 1	122	376.47	

Deed of land. March 23, 1878. William Drummond and Amantha Drummond to James Hearn. 90 acres of land, part of lot #8, Concession 2, Lanark Township.(1) (original copy) (2) part of same transaction (3) part of same transaction plus copies	D	In Keith Storie file in tub, rm 1	122	376.48	
Deed of Land, Robert Lawson Jr. to James Heron, March 4, 18892 copies	D	In Keith Storie file in tub, rm 1	122	376.49	
Deed of Bargain & SaleJohn McDermott & wife Elizabeth McDermott of Ramsay Twp. Selling 200 acres in Lavant Twp. to Robert Herron in 1876	D	In Keith Storie file in tub, rm 1	122	376.5	
Deed of Land, John Heron the Elder to James Heron & John Heron the Younger, May 31, 1878- plus one copy	D	In Keith Storie file in tub, rm 1	122	376.51	
CopyJohn Keaton & Sarah Keaton to James Herron & John Herron the Younger, Feb. 7 1882. East half lot 10, Concession 2, Lanark Twp.	D	In Keith Storie file in tub, rm 1	122	376.52	
Registry Office copy of lot 9, Concession 3, Lanark Twp. From Patent to 1987	D	In Keith Storie file in tub, rm 1	122	376.53	
Settlement of an estate between John Herron & Robert Herron in Little Falls, MinnesotaOf interest is the Bank draft from 1900 plus an envelope of timber transactions, 1940's	D	In Keith Storie file in tub, rm 1	122	376.54	
Package preparing for the application to the Province to purchase the Herrons Property in the 1980's, including many photocopied land transactions. Also a History of Herron's Mills written by Mary Storie on Mill letterhead	D	In Keith Storie file in tub, rm 1	122	376.55	

a) Deed of Bargain and Sale between John Campbell and William Johnston. May 3, 1856. 26 acres of land, part of north-east half of lot #8, Concession 2, Lanark Township. b) Deed of Bargain and Sale between Anne Johnston and John Yuill. (original copy). December 2, 1858. (Anne Johnston was the widow of William Johnston, township of Drummond.) 26 acres of land, part of north-east half of lot #8, Concession 2, Lanark Township.	D	In Keith Storie file in tub, rm 1	122	376.40 a- b	
a) Deed of Bargain and Sale between John Campbell and William Johnston. May 3, 1856. 26 acres of land, part of north-east half of lot #8, Concession 2, Lanark Township. b) Deed of Bargain and Sale between Anne Johnston and John Yuill. (original copy). December 2, 1858. (Anne Johnston was the widow of William Johnston, township of Drummond.) 26 acres of land, part of north-east half of lot #8, Concession 2, Lanark Township.	D	In Keith Storie file in tub, rm 1	122	376.40 a- b	
Statutory Deed of Land. March 14, 1878. John Hearn and Mary Hearn to James Hearn (occ. miller) and John Hearn Jr. (occ. miller). West half of lot #9, Concession 3, Lanark Township. (Saving and accepting one half-acre, sold and conveyed for a school site and one half-acre sold and conveyed to one James Munro. Describes the Clyde River rights of the purchasers.) (a) original and b) photocopy of original)	D	In Keith Storie file in tub, rm 1	122	376.45 a- b	

Statutory Deed of Land. March 14, 1878. John Hearn and Mary Hearn to James Hearn (occ. miller) and John Hearn Jr. (occ. miller). West half of lot #9, Concession 3, Lanark Township. (Saving and accepting one half-acre, sold and conveyed for a school site and one half-acre sold and conveyed to one James Munro. Describes the Clyde River rights of the purchasers.) (a) original and b) photocopy of original)	D	In Keith Storie file in tub, rm 1	122	376.45 a- b	
Petitions requesting deeds for their land from settlers who have performed their settlement duty. Lanark, Dalhousie, North Sherbrooke, Ramsey, 1830's	D	Gen.Library- red plastic folder, legal size	122	126	
Deed of land, Susannah Rankin to George Stewart, April 19, 1900	D	Legal Transaction File	122	77	
Deed of land, Christine Aitkman to Isabella Mather, July 23, 1892	D	Legal Transaction File	122	78	
Probate of will of Christina Aitkman, July 5, 1898	D	Legal Transaction File	122	79	
Grant, 100 acres August 4, 1837, Walter Stirling, West Half Lot 22 Concession 10 Lanark Township		Legal Transaction File	122	504	
Will & Testament: Sept 14, 1914. Oliver Caldwell	D	drawer #4left,case#1	122	736	
Deed: Property of E. Kennedy. R.R.#4 Almonte, ON. 256-1760. May 13, 1852	D	drawer #4left,case#1	122	737	
Deed: Last Will & Testament, Elaine Kennedy, RR#4 Almonte, ON.	D	drawer #4 left,case #1	122	738	
Greer, Harvey. Renfrew County. Documents: (a) Summons (b) Court Summons, Pertaining to mortgage (c ) Agreement of Purchase and Sale	D	Legal Transaction File	122	794	

		T		]	
Deeds - a) Crawford Dodds to James D. Dodds, 1900 b) James Campbell to William Stead Sr., 1877, c) Rev. Robert K. Black to William Croft 1858, d) William Caldwell to Michael Valelly 1855	D	Case #1, Drawer #3 left	122	988	
Land Grant - Hugh MacEwen, Lanark Township 1837, 125 acres, west half 14, Concession 4 and part lot 6, lot 3 Concession 2	D	Case #1, Drawer #3 left	122	989	
Endenture of Bargain or Sale - a) Helen Borrowman to Edward Guthrie 1859, b) Robert Allan to Michael Valelly 1865	D	Case #1, Drawer #3 left	122	990	
Fire Insurance Policy - William Somerville insuring his property for \$400 at a premium of \$5.00, presumably per year, May 1896	D	Case #1, Drawer #3 left	122	991	
Deeds - a) Crawford Dodds to James D. Dodds, 1900 b) James Campbell to William Stead Sr., 1877, c) Rev. Robert K. Black to William Croft 1858, d) William Caldwell to Michael Valelly 1855	D	Legal Transaction File	122	988	
Land Grant - Hugh MacEwen, Lanark Township 1837, 125 acres, west half 14, Concession 4 and part lot 6, lot 3 Concession 2	D	Legal Transaction File	122	989	
Deedof Bargain and Sale, Isabella Paul to Robert McDougall, February 1904. See mural, front door for illustration of property.	D	Legal Transactions File	122	2045.1	
Deed of Bargain and Sale, John McFarlane Jr. to John McFarlane Sr., 1880. Lanark Township, east half of lot 13 in the 10th Concession, and west half of lot 13 in the 11th Concession.	D	Legal Transactions File	122	2045.2	
Deed of Bargain and Sale, John and Mary McFarlane to John McFarlane (younger), 1873. East half of Lot 13 in the 10th Concession, and west half of Lot 13 in the 11th Concession.	D	Legal Transactions File	122	2045.3	


Deed of Bargain and Sale (with dower), John Sutherland (Ramsay Township) to John McFarlane (Lanark Township). Half acre, west half of Lot 22, Concession 2, also a part of the west half of Lot 23, Concession 2 (Ramsay Township). 1863.	D	Legal Transactions File	122	2045.4	
Letter of Administration to the estate of John McFarlane, September 10, 1893.	D	Legal Transactions File	122	2045.5	
Mortgage, John McFarlane (first part) and John Sutherland (second part), \$1800. West half of Lot 22, Concession 2 (Ramsay Township), half acre, also part of west half of Lot 23, Concession 2 (Ramsay Township). December 1862.	D	Legal Transactions File	122	2045.6	
Crown Lands Department(Quebec) reciept of money for John McFarlane. March 19, 1862.	D	Legal Transactions File	122	2045.7	
Reciept from Bank of Upper Canada to John McFarlane, March 20, 1861, for east half of Lot 13, Concession 10, Lanark.	D	Legal Transactions File	122	2045.8	
Deed of Land (Conveyance of Land in an estate transaction), John McFarlane (Lanark) to Herbert Lundy (Almonte), August 3, 1896. East half of Lot 13, 10th Concession and west half of Lot 13, 11th Concession. Property sold for \$2400.	D	Legal Transactions File	122	2045.9	
March 22, 1843. (Original copy) Grant from the Crown. West half of Lot 13, 11th Concession, Lanark Township, 100 acres. Grant given to John McFarlane.	D	Legal Transactions File	122	2045.ten	
September 5, 1862. (Original Copy) Crown Land Grant. To John McFarlane. East half of Lot 13, 10th Concession.	D	Legal Transactions File	122	2045.11	

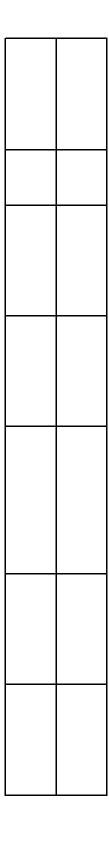
Mortgage, John McFarlane (younger) to John McFarlane Sr. March 20, 1873. 200 acres, east half of Lot 13, 10th Concession, and west half of Lot 13, 11th Concession.	D	Legal Transactions File	122	2045.12	
East 1/2 Lot 12, Concession #5, Lanark, confirming John Blackburn's purchase.	D	Room #1, Tubs, under television	122	2045.13	
Significant letter, to Mr. J. MacFarlane, Farmer, Near New Lanark, Upper Canada, North America September 14, 1853	D	Legal Transactions File	122	2045.14	
Significant letter, to Mr. J. MacFarlane, 11th Concession, Scotch Bush Bromley Post Office, 3rd Chute Bonechere 28 November 1849	D	Room #1, Tubs, under television	122 2045.15	2045.15	
Significant letter, to Mr. J. MacFarlane, Rosetta Post Office, 1874, from his brother, Fort Gary Manitoba	D	Room #1, Tubs, under television	122	2045.16	
Significant letter, to Mr. J. MacFarlane, Rosetta Post Office, 1874, from his brother, Winnipeg, Manitoba	D	Room #1, Tubs, under television	122	2045.17	
Significant letter, to Mr. J. MacFarlane, Farmer & Cabinet Maker, Lanark Distric of Bathurst, Upper Canada by Montreal, British North America. From John Barclay, Glascott, 28 August 1841,	D	Room #1, Tubs, under television	122	2045.18	
Deed for Lot 17 Con 11-East & West parts of the Clergy Reserve sold to James Tierney for fifty-eight pounds, ten shillings - bought from ? Aitken 1844	D 70's	In stairwell near landing, front hall	143	16	
Endenture of Bargain or Sale - a) Helen Borrowman to Edward Guthrie 1859, b) Robert Allan to Michael Valelly 1865	D	Legal Transaction File	122	990	

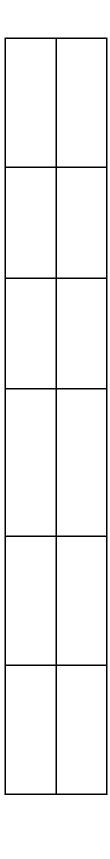
Wills(a) 1874Robert Affleck, 1809- 1884, (son of Robert "The Weaver" 1779-1838) & Mary Borrowman Affleck (b) William Rodger, April 1, 1896 c) Mary Affleck, March 4, 1902	D	Legal Transaction File	154	10 a-c	
Mortgages(a)William Rodger to Alexander ForgieApril 2, 1864E half Lot 10, Concession 7, Lanark Twp\$960. (b) William Rodger to Robert PeacockSept. 17, 1874E 1/2 lot 9, 7th concession & s/w quarter of west half lot 9 in 8th concession\$1600. (c) William Rodger to Robert BrashAug. 24, 185350 poundsE half lot 18, concession 7 & W half lot 19 in the 8th concession	D	Legal Transaction File	154	11 a-c	
Grants(a) Province of Upper Canada, Queen Victoria, grants Thomas Muir, 100 acres in Lanark, Bathurst DistrictE1/2 lot 10, 7th concessionApril 25, 1839 (b) Province of Upper Canada, 1825, George IV grants Joseph Stoddart 100 acresW1/2 lot 9, concession 8, Lanark Bathurst District c) Province of Upper Canada, Queen Victoria, 1839, grants Gilbert Forgie E1/2 lot 9, concession 7, Lanark, Bathurst District	D	Legal Transaction File	154	12 a-c	


Deeds(a) of bargain & sale between Alexander Forgie & William Rodger, Jan. 1858E1/2 lot 10 con. 7 Lanark (original document) (b) from Gilbert Forgie to Robert Peacock-back half lot 9, con 7, 100 acres, Lanark Twp. For 86 poundsApril 11, 1840 (original document) c) from Thomas & Ellenor Harding to William Dick for 200 poundsN.E. 1/2 lot 14 con. 7, Lanark1869 (d) Gilbert Forgie to Alexander Forgie, 1841E1/2 lot 10, 7th con, Lanark100 acres (original document) (e) James Rodger (the elder) & William Dick100 acresW1/2 lot 14, con 7 Lanarkfor 100 pounds1861 (original document) (f) Robert & Catherine Peacock to William Rodger25 acres -W 1/2 lot 9 con 8, Lanark, 1864 (original document) (g) Attorneys for Canada Co., Goderich release to James Rodger 200 acreslot 14, con 7 Lanark, 1847 for 87 pounds, 10 shillings (original	D	Legal Transaction File	154	13a to k	
BondAlexander Forgie to Gilbert Forgie 100 acres, E1/2 lot 10, con 7, Lanark for 160 pounds, 1842	D2006	Legal Transaction File	154	14	
Indenture of Bargain & Salefrom James Rodger to Thomas Harding, 1869-100 acres E 1/2 lot 14, con 7, Lanark for 150 pounds	D2006	Legal Transaction File	154	16	
Treasurers DeedTwp of Lavant (Wm Robertson & William Fraser are officials) sells to Robert Affleck 200 acres, lot 24, con 5, Lavant for \$15back taxes on the property 1868 (two copies) a&b	D 2006	storage Case 1, left side, drawer 3	154	15a b	
Deed, Caldwell, Lot 25 Lanark Township	D 70's	see 122.988- d-case #1, drawer 3 left	193	16	

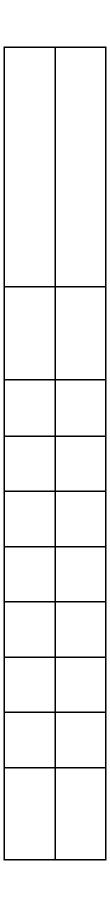
Deed, Robert Allen	D 70's	see 122.990b case #1 drawer 3 left	193	17	
--------------------	--------	---	-----	----	--











_	

